one year later ...

data status:

- * both KA and WCR data were refined and new archives produced
- * known problems with in situ data: reverse flow temp. sensor wetting; usual PMS probe questions
- * known issues with radar data: attenuation; velocity error

brief notes posted on these:

- selection of common reference frame for SPol and aircraft data
- jan 18-19 mini-cyclone
- C-130 and King Air in-trail cloud penetration for instrument intercompariso

most work done so far on these:

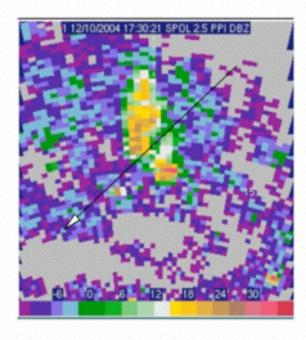
- jan 11 long-loved cell cluster; 13 passes
- jan 14 "statistical" sampling of 26 clouds
- dec 10, jan 17

themes to pursue:

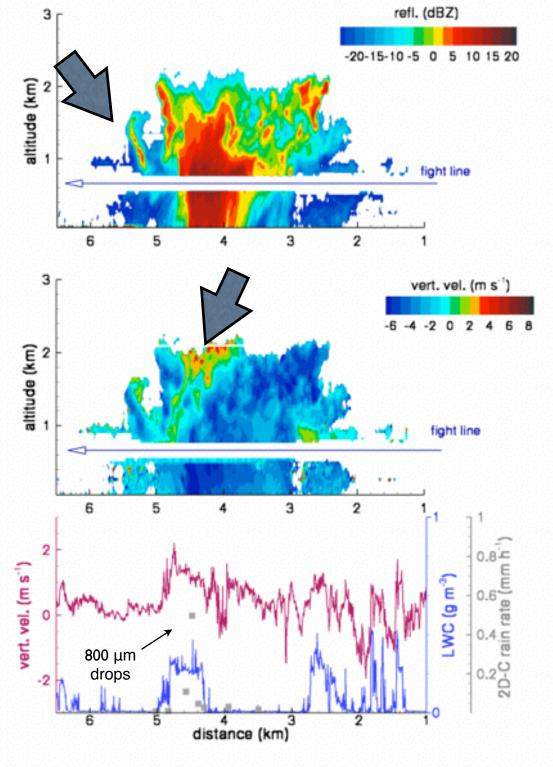
- Updrafts are are fragmented thermals, not echo-weak, contiguous entities.
 Small fractions of cloud volumes are updraft.
- Frequent coincidence of updrafts and precipitation is notable. Preferred growth of large drops in updrafts is evident (e.g. jan 17, etc.).
- Erosion of horizontal momentum carried from below cloud base in thermals is slow compared to loss of LWC, hence it appears that LWC removal by precipitation is more important than entrainment.
- Clear correlation between LWC and vertical velocity.
- Buoyancy ??
- Some cloud clusters have exceptionally long lives (e.g. dec 23, jan 11, ...)
- The major puzzle: causes for mesoscale organization (e.g. jan 14,).

RICO 20051210 17:28:26 - 17:29:52 656 m altitude Pass along 245° heading.





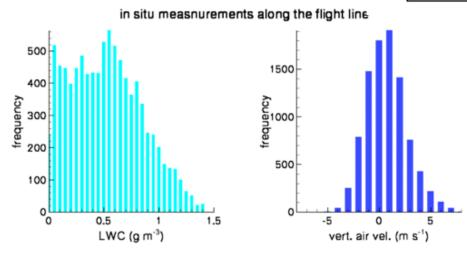
SPol 17,30,35 2.5° ~ 0.7 km



2050114 18:20-19:201685 m altitude1-Hz data33 km in cloud (14% of total path)

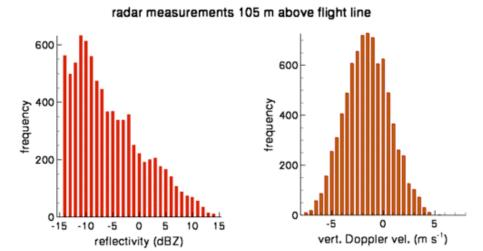
in situ data


	percentile						
	1	5	10	50	90	95	99
w (m s ⁻¹⁾	-2.7	-1.7	-1.1	1.1	3.8	4.8	6.6
LWCg m ⁻³	0.037	0.070	0.12	0.53	0.99	1.1	1.3

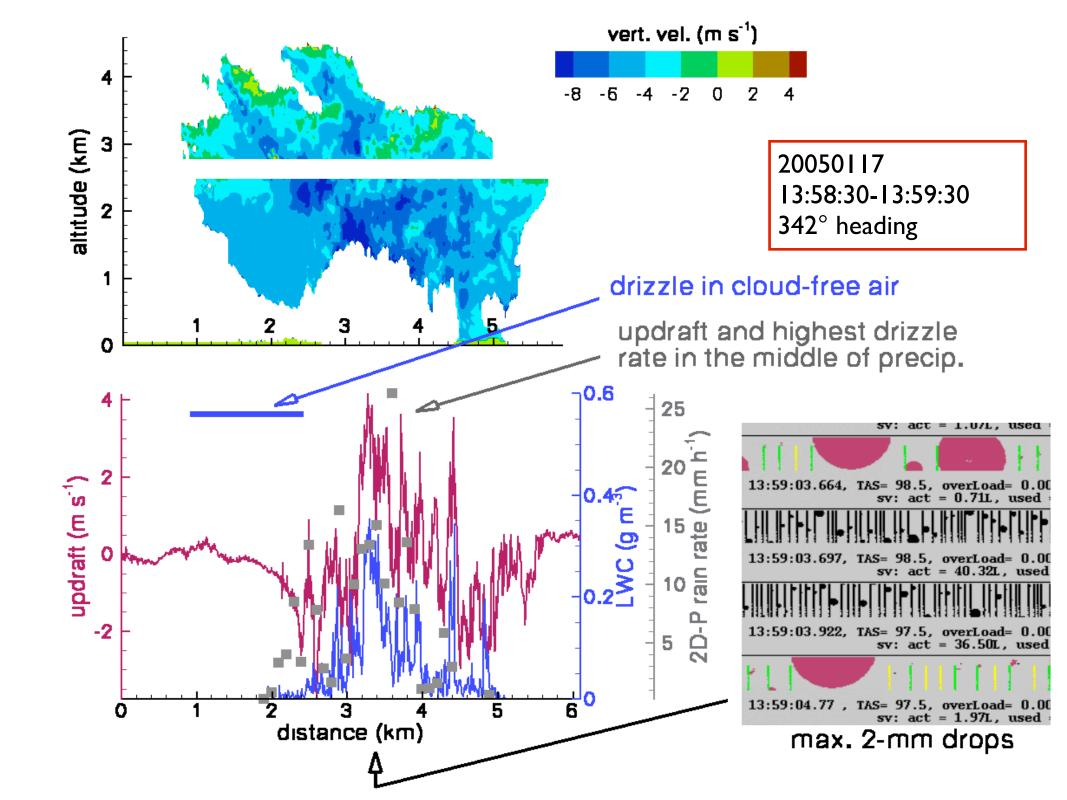





velocity threshold	fraction of echo (%)		
(m s ⁻¹)	area (mean ± std. dev.)		
-2	53 ± 20		
-1	36 ± 18		
0	21 ± 14		
1	11 ± 8		
2	4.8 ± 4.2		
3	2.0 ± 1.6		
4	0.93 ± 0.3		



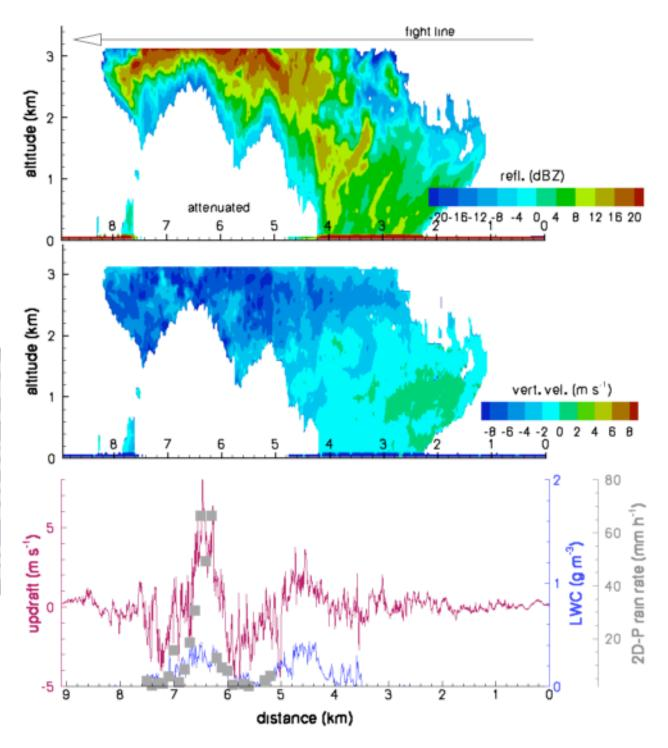


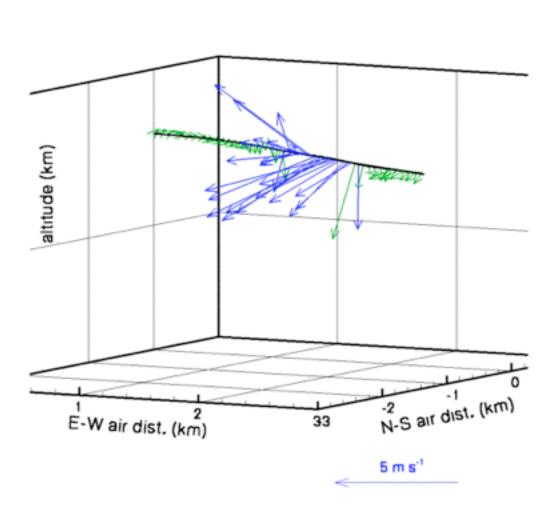




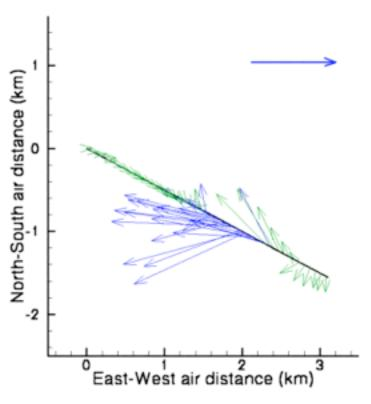


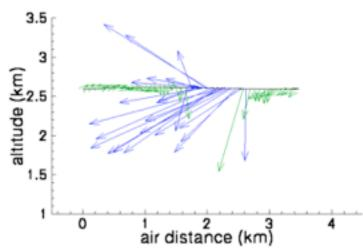
RICO 1/17/2005 3226 m altitude 13:52:40 - 13:54:10 Pass along 250° heading.

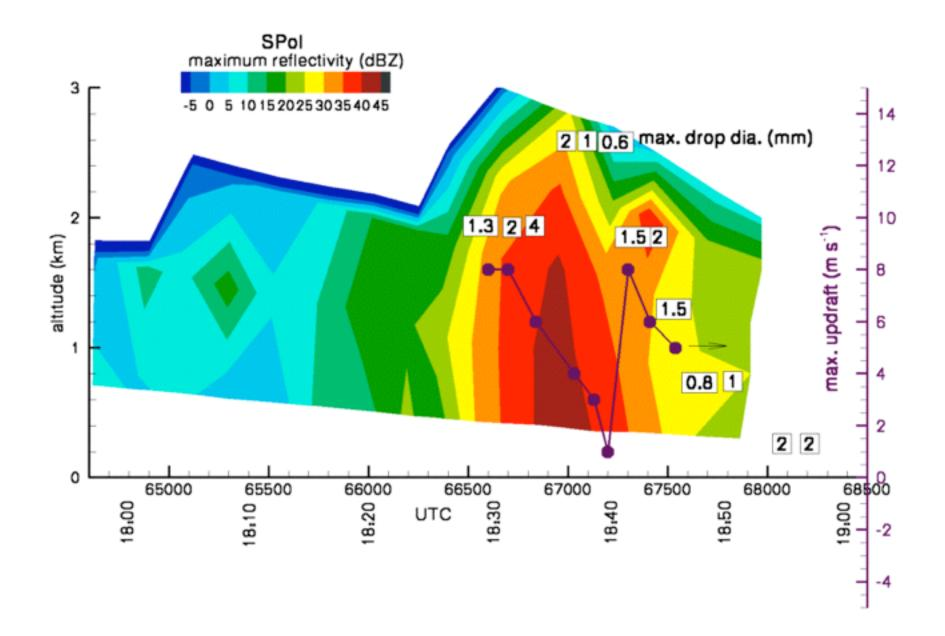




RICO 1/11/2005 18:38:26 - 18:39:02 2620 m altitude pass, 117° heading air velocity with respect to advecting frame







RICO 1/11/2005 SPol and King Air data for long-lived cell cluster.

SPol maximum reflectivity as color field (can be single pixel).

King Air in situ updraft maxima on right hand scale.

Max. drop sizes from 2D-C and 2D-P probes are indicated at the altitudes of the penetrations.