

TORERO DATA MANAGEMENT UPDATE

Steve Williams, Linda Echo-Hawk, and Janine Aquino

NCAR Earth Observing Laboratory (EOL)

Computing, Data, and Software Facility (CDS)

Boulder, Colorado

TORERO Data Workshop CIRES, Boulder, CO 23-25 July 2012







TORERO Data Management Web Site at NCAR/EOL



TROPICAL OCEAN TROPOSPHERE EXCHANGE

OF REACTIVE HALOGEN SPECIES AND OXYGENATED VOC

(TORERO)

What's New?

TORERO Data Workshop, 23-25 July 2012, Tentative Agenda - revised 20 July 2012 AGU Session A075: Tropospheric Chemistry and Tropical Oceans

AGU Fall Meeting, San Francisco, 3-7 December 2012 (Abstracts due 8 August 2012)

Project Description

Scientific Objective

The scientific objective of the TORERO project was to study the release, transport and fate of reactive halogen gases and oxidized VOCs, and their effect on the atmospheric oxidation capacity in the Eastern Tropical Pacific Ocean during the season of high biological ocean productivity. The project timeframe was coincident with a proposed complementary research vessel project in the same area, however TORERO science was not dependent on concurrent ship operations.

The project utilized the NSF/GV aircraft to fly at several altitudes collecting remote sensing and in-situ data. The GV was based in San José, Costa Rica and deployed to approximately 105°W longitude. An early campaign, forward deployment to Antofagasta in central Chile to study the Southern Ocean during three flights also took place before ferrying to San José for the remaining 4 weeks of the deployment.



TORERO utilized the GV capabilities very well both in terms of the wide altitude envelope and long operating range that were required to reach the project's objectives. Some compromises had to be made to accommodate the desired payload, and payload support during forward deployments was limited.

Contact Information

Principal Investigator:

Rainer Volkamer, Univ. of Colorado Rainer.Volkamer AT colorado.edu

EOL Coordination:

José Meitín, Field Project Services meitin AT ucar.edu

Pavel Romashkin, Research Aviation Facility pavel AT ucar.edu

Data Access

TORERO Data Archive (under development)

Draft Data Policy Dataset Documentation Guidelines Data Submission Instructions TORERO Field Catalog

Publications



TORERO Publications

Meetings and Presentations

Meetings and Presentations

AGU Session A075: Tropospheric Chemistry and Tropical Oceans

Documents

TORERO Documents Aircraft Documentation TORERO Deployment Information



Mailing Lists

TORERO Mailing List

Media and Outreach

- Project Description
- Data Access & Field Catalog
- Publications
- Documentation
- Meetings and Presentations
- Mailing Lists
- Education and Outreach
- Related Web Pages
- PI and Contact Information

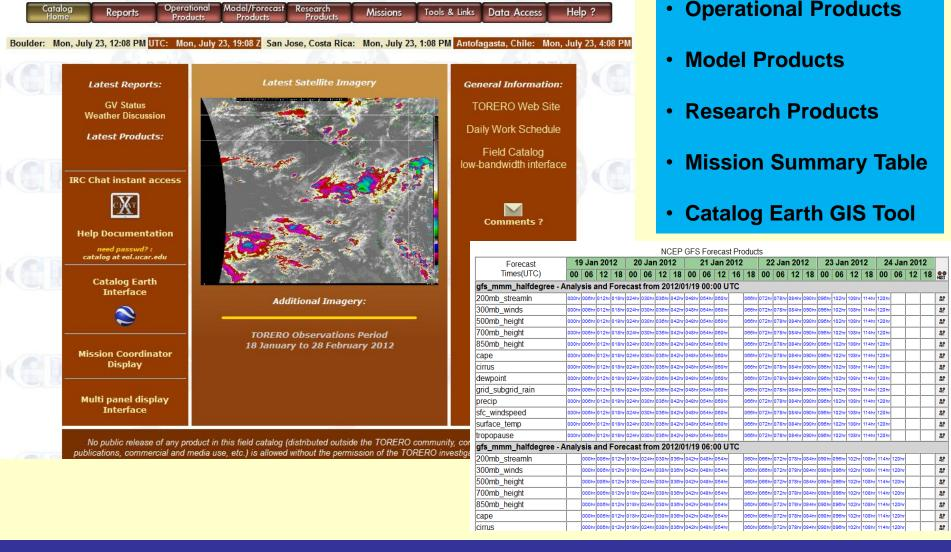
http://www.eol.ucar.edu/projects/torero/

TORERO Field Catalog

Daily Reports

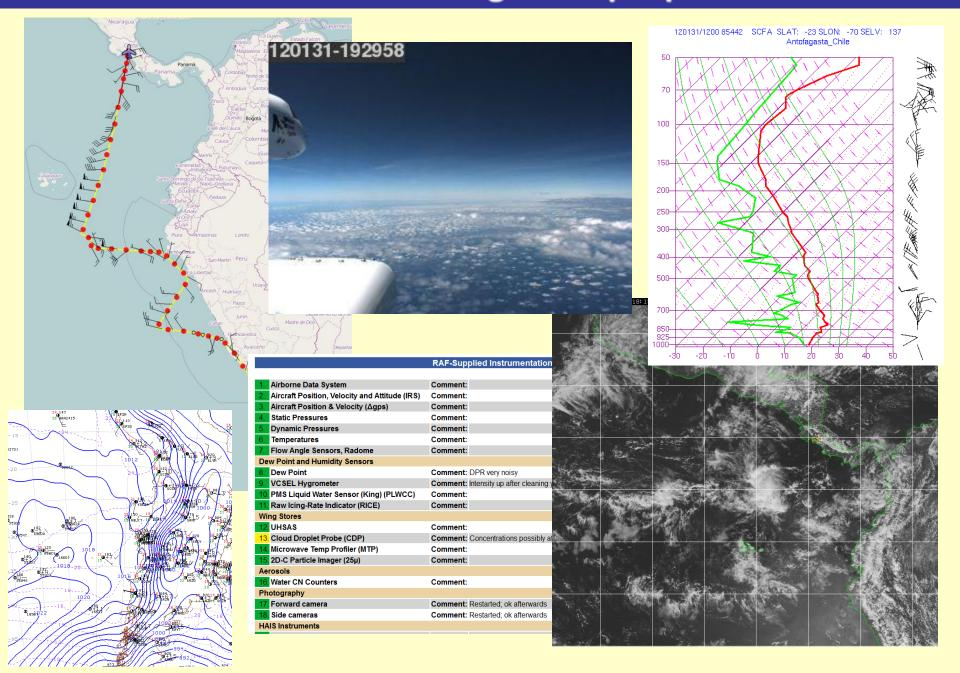
TORERO

FIELD CATALOG



http://catalog.eol.ucar.edu/torero/

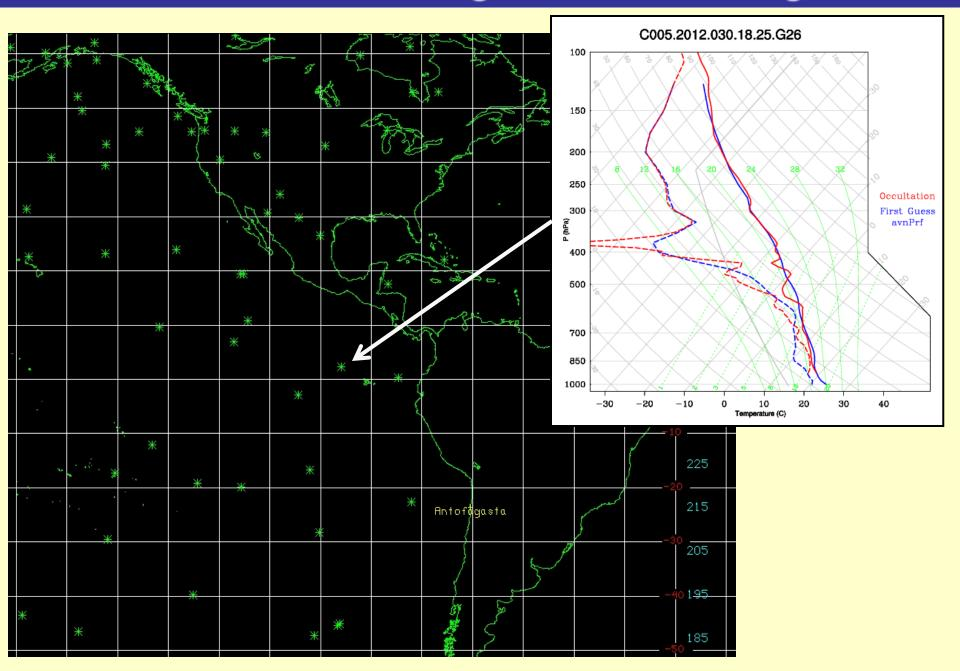
TORERO Field Catalog – Sample products



NCAR GV Aircraft Flights

Date	Flight ID	Flight Track	Animations	Plots	Camera Summary	Catalog Products	Flight Summary	Mission Description
18 January 2012	FF01	<u>kml</u>	<u>IR</u> <u>VIS</u>			Operational Model Research		
19 January 2012	RF01	<u>kml</u> png	<u>IR Chile</u> <u>IR Galapagos</u> <u>VIS Chile</u> VIS Galapagos		Summary	Operational Model Research	Ops Summary	Peru upwelling, horizontal gradient sampling, vertical profiles Repeat Module 1
21 January 2012	RF02	<u>kml</u> png	IR Chile VIS Chile	Plots		Operational Model Research	Ops Summary	Chilean Upwelling - Stratospheric Intrusion - Biomass burning from Africa Module 2b
24 January 2012	RF03	<u>kml</u> png HakuhoMaru kml Kaimimoana kml	IR Chile VIS Chile	Plots		Operational Model Research		Remote Open Ocean - Stratospheric Air - Subtropical Jet - Low approach SCFA
27 January 2012	RF04	<u>kml</u> png HakuhoMaru kml Kaimimoana kml	IR Chile VIS Chile	<u>Plots</u>		Operational Model Research		Chilean upwelling - Deep convective outflow - Coastal gradients near SCFA
29 January 2012	RF05	<u>kml</u> png Kaimimoana kml	IR Chile VIS Chile	Plots		Operational Model Research		Oligotrophic ocean – Tropopause – Cirrus sampling - Coastal gradients
31 January 2012	RF06	<u>kml</u> png Kaimimoana kml	<u>IR Chile</u> <u>IR Galapagos</u> <u>VIS Chile</u> VIS Galapagos	Plots		Operational Model Research		Cirrus sampling – Peru upwelling – RV Hakuho Maru – Tropical deep convection
3 February 2012	RF07	<u>kml</u> png Kaimimoana kml	IR Galapagos VIS Galapagos	Plots		Operational Model Research		Tropical deep convection – RV Hakuho Maru
4 February 2012	RF08	kml png Kaimimoana kml	IR Galapagos VIS Galapagos	Plots		Operational Model Research		RV Hakuho Maru - Tropical deep convection

TORERO Field Catalog – COSMIC Soundings




TORERO Field Catalog Statistics

- Reports/Summaries (Status, Mission, and Operations)
 160 documents and 50 image files (0.12 MB)
- Research Platform Products (Aircraft, Surface, Lidar, Upper Air)
 3,690 product files (0.14 MB)
- Operational Products (Satellite, Surface, Radar, Upper Air)
 247,055 product files (123.5 GB)
- Model Output Imagery (Analysis and Forecast Fields)
 742,434 product files (29.0 GB)
- Google Earth Products
 17,719 product files (0.51 GB)
- TOTALS: 1,011,058 Files (153.28 GB)



TORERO GV Digital Camera Movies



TORERO

TROPICAL OCEAN TROPOSPHERE EXCHANGE OF REACTIVE HALOGEN SPECIES AND OXYGENATED VOC

JANUARY 15 - FEBRUARY 26, 2012 NCAR/NSF GV (HIAPER)

Digital Camera Movies

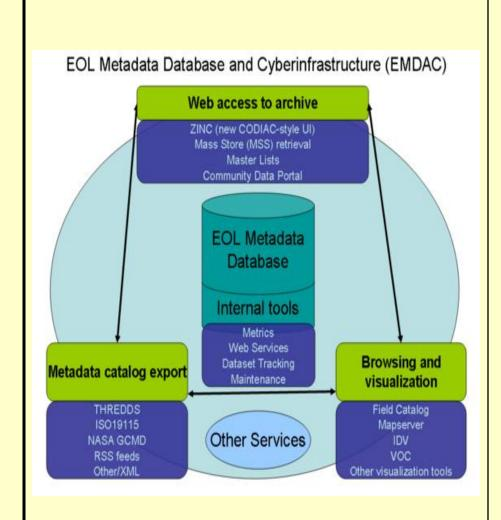
This page contains movies created from images taken by forward-, down-, left-, and right-looking cameras mounted on the NSF/NCAR G-V during TORERO. Movies are final and contain selected data parameters along the right. (Read more...)

Movies can be ordered from the EOL TORERO data archive via codiac

RF01	RF02	RF03	RF04	RF05
2012/01/19	2012/01/21	2012/01/24 12:35:30-20:32:45	2012/01/27	2012/01/29
13:52:00-21:40:00	12:43:30-21:05:30		12:49:00-21:12:30	14:18:00-22:07:00
RF06	RF07	RF08	RF09	RF10
2012/01/31	2012/02/03	2012/02/04	2012/02/07	2012/02/10
15:10:30-22:43:30	15:00:00-22:23:30	14:50:30-22:20:30	14:23:00-22:49:00	14:28:30-22:21:30
RF11	RF12	RF13	RF14	RF15
2012/02/12	2012/02/14	2012/02/17	2012/02/19	2012/02/22
13:53:30-21:42:00	14:02:00-22:22:30	14:12:30-21:51:28	14:31:00-23:00:30	14:10:00-23:04:00



EOL DATA MANAGEMENT



EOL Data System (EMDAC)

Primary means for all project scientists and researchers to browse and retrieve data from any EOL-supported projects

Features:

- Long-term field project data archival and distribution
- Interactive data browsing, subsetting, and format translation
- Web-based access
- Value-added datasets
- Data documentation

TORERO Data Archive (Master List)



DATA BY CATEGORY

- Aircraft
- Ancillary
- Chemistry
- Land Based
- Model
- Oceanography
- Photography
- Radar
- Satellite
- Ship Based
- Upper Air

Back to TORERO

Email comments & questions to codiac@ucar.edu

TORERO Data Sets

Data Set Name (Responsible Group/Pls shown in parentheses)	Date Posted	Info
Aircraft		
Aircraft: NSF/NCAR GV		
GV Aircraft Table of Flights [/NCAR-EOL]	New 2012-07-17	
GV AMAX DOAS Report [Volkamer/CU]	New 2012-07-17	
GV AMAX-DOAS Data [Volkamer/CU]		
GV Carbon Monoxide (CO) by VUV Flourescence Data [Campos/NCAR-ACD]		
GV CN NMASS Aerosol Data [Rogers, Brock/NCAR-RAF,NOAA-ESRL]		
GV CO2 and CH4 (Picarro) Data [Campos/NCAR-ACD]		
GV Digital Camera jpg Imagery (Downward-Looking) [Beaton/NCAR-RAF]	2012-04-17	RE M
GV Digital Camera jpg Imagery (Forward-Looking) [Beaton/NCAR-RAF]	2012-04-17	RE
GV Digital Camera jpg Imagery (Left-Looking) [Beaton/NCAR-RAF]	2012-04-17	RE
GV Digital Camera jpg Imagery (Right-Looking) [Beaton/NCAR-RAF]	2012-04-17	Ri
GV Digital Camera Movies with data - final [/NCAR-RAF]	New 2012-07-23	Ri
	New	lem.

http://data.eol.ucar.edu/master_list/?project=TORERO

TORERO DATA SUBMISSION



TORERO DATA SUBMISSION INSTRUCTIONS

The TORERO home page contains relevant links to project and data documentation, distributed data access, and other collaborating projects' data sets.

An initial master list of all TORERO international data sets (with links) has been compiled to provide easy access to all TORERO data sets (both operational and research). Data sets are grouped by platform and sorted by data type (i.e., aerosol, cloud properties, radar, satellite, etc.). This list will be updated frequently. It is available directly at TORERO Master List.

If you collected data for TORERO, please review this list to verify that your data set(s) are properly named with the appropriate Principal Investigators (PIs) identified. Please e-mail any corrections, additions, or deletions directly to Steve Williams. If you already have your data sets available on-line, please provide the web link or FTP access information. Once your data set (with metadata) is available, a link will be provided from the master list web page along with a submission date to track future data set upgrades or revisions (if needed).

Please submit your data set(s) (including accompanying metadata or documentation files) to the TORERO Long-term Data Archive at NCAR Earth Observing Laboratory. Data set (and metadata) submission guidelines are available by direct link at: http://www.eol.ucar.edu/projects/torero/dm/data_documentation_guidelines.html.

To expedite matters, the EOL has established an anonymous FTP capability to accept your TORERO data set(s). The Internet address is:

FTP: ftp.eol.ucar.edu

Login: anonymous (No password required.)

cd /pub/data/incoming/torero

It is very important to **send an e-mail to sfw at ucar.edu indicating that the data file(s) have been FTPed**, along with the file(s) names, data contact information, any data restrictions, and appropriate file documentation (i.e., data formats, descriptions, acknowledgments, and metadata). Documentation files may be e-mailed to **sfw at ucar.edu** directly if preferred. **If password protection is required for these data, please indicate this at the time of submission.** You will receive a unique "user ID" and "password" that can be changed at any time upon request. For users without direct Internet access, or if your data set(s) are too large to FTP, you may send digital file(s) on magnetic or optical media (with documentation) by conventional mail to the EOL shipping address below.

Thank you very much for your assistance in providing final data to the TORERO archive. Feel free to contact me should you encounter any problems or have any questions.


Steve Williams TORERO Data Manager

Steve Williams NCAR Earth Observing Laboratory (EOL)

Telephone: (303)497-8164 Facsimile: (303)497-2044 Internet: sfw at ucar.edu



TORERO PROJECT PUBLICATIONS LIBRARY



TROPICAL OCEAN TROPOSPHERE EXCHANGE

OF REACTIVE HALOGEN SPECIES AND OXYGENATED VOC

(TORERO)

Publication References

How to Submit Publication References to this List

Publica	tions	Conferences		Reports	Theses		Other Citation Links
Publicat	ions						
A-D	E-H	I-L	M-P	Q-T	U-Z	Back to Top	
Confere	nce Proc	eedings					
A-D	E-H	I-L	M-P	Q-T	U-Z	Back to Top	
Reports							
A-D	F-H	T-I	M-D	0-т	II-7	Back to Tou	

VOCALS PROJECT PUBLICATIONS LIBRARY

Publications

A-D E-H	I-L	M-P	Q-T	U-Z	Back to Top
---------	-----	-----	-----	-----	-------------

- Abel, S. J., and I. A. Boutle, 2012; An improved representation of the raindrop size distribution for single-moment microphysics schemes, Q.J.R. Meteorol, Soc. doi: 10.1002/gi.1949.
- Abel, S. J., D. N. Walters, and G. Allen, 2010: Evaluation of stratocumulus cloud prediction in the Met Office forecast model during VOCALS-REx. Atmos. Chem. Phys., 10, 10541-10559, doi:10.5194/acp-10-10541-2010.
- Allen, G., H. Coe, A. Clarke, C. Bretherton, R. Wood, S. J. Abel, P. Barrett, P. Brown, R. George, S. Freitag, C. McNaughton, S. Howell, L. Shank, V. Kapustin, V. Brekhovskikh, L. Kleinman, Y.-N. Lee, S. Springston, T. Toniazzo, R. Krejci, J. Fochesatto, G. Shaw, P. Krecl, B. Brooks, G. McMeeking, K. N. Bower, P. I. Williams, J. Crosier, I. Crawford, P. Connolly, J. D. Allan, D. Covert, A. R. Bandy, L. M. Russell, J. Trembath, M. Bart, J. B. McQuaid, J. Wang, and D. Chand, 2011: South East Pacific atmospheric composition and variability sampled along 20°S during VOCALS-REx. Atmos. Chem. Phys., 11, 5237-5262, doi:10.5194/acp-11-5237-2011.
- Allen, G., G. Vaughan, T. Toniazzo, H. Coe, P. Connolly, S. E. Yuter, C. D. Burleyson, P. Minnis, and J. K. Ayers, 2012: Gravity-wave-induced perturbations in marine stratocumulus. Q.J.R. Meteorol. Soc., doi: 10.1002/qj.1952.
- Benedict, K. B., T. Lee, and J. L. Collett Jr., 2012: Cloud water composition over the southeastern Pacific Ocean during the VOCALS regional experiment. Atmos. Environ., 46, 104-114, doi:10.1016/j.atmosenv.2011.10.029.
- Berner, A. H., C. S. Bretherton, and R. Wood, 2011: Large-eddy simulation of mesoscale dynamics and entrainment around a pocket of open cells observed in VOCALS RF06. Atmos. Chem. Phys. Discuss., 11, 13317-13353, doi:10.5194/acpd-11-13317-2011.
- Boutle, I. A., and S. J. Abel, 2012: Microphysical controls on the stratocumulus topped boundary-layer structure during VOCALS-REx, Atmos. Chem. Phys., 12, 2849-2863, doi:10.5194/acp-12-2849-2012.
- Brenguier, J.-L., F. Burnet, and O. Geoffroy, 2011: Cloud optical thickness and liquid water path does the *k* coefficient vary with droplet concentration?, Atmos. Chem. Phys., 11, 9771-9786, doi:10.5194/acp-11-9771-2011.
- Bretherton, C. S., R. Wood, R. C. George, D. Leon, G. Allen, and X. Zheng, 2010: Southeast Pacific stratocumulus clouds, precipitation and boundary layer structure sampled along 20°S during VOCALS-REx. Atmos. Chem. Phys., 10, 10639-10654, doi:10.5194/acp-10-10639-2010.
- Caldwell, P., and C. S. Bretherton, 2009: Large Eddy Simulation of the Diurnal Cycle in Southeast Pacific Stratocumulus. J. Atmos. Sci., 66, 432-449, doi: 10.1175/2008JAS2785.1.
- Caldwell, P., and C. S. Bretherton, 2009: Response of a Subtropical Stratocumulus-Capped Mixed Layer to Climate and Aerosol Changes. J. Climate, 22, 20-38.
- Caldwell, P., C. S. Bretherton, and R. Wood, 2005: Mixed-Layer Budget Analysis of the Diurnal Cycle of Entrainment in Sotheast Pacific Stratocumulus. J. Atmos. Sci., 62, 3775-3791, doi: 10.1175/JAS3561.1.
- Chaigneau, A., M. Le Texier, G. Eldin, C. Grados, and Ó. Pizarro, 2011: Vertical structure of mesoscale eddies in the eastern South Pacific ocean: a composite analysis from altimetry and Argo profiling floats, J. Geophys. Res., doi:10.1029/2011JC007134, in press.



TROPICAL OCEAN TROPOSPHERE EXCHANGE

OF REACTIVE HALOGEN SPECIES AND OXYGENATED VOC

(TORERO)

TORERO Planning Workshop

Agenda

October 31 - November 1, 2011 FL1, Room 2198, EOL Atrium

Day 1 – Monday, October 31 REGISTRATION & CONTINENTAL BREAKFAST 8:00-8:40 Welcome & Introductions 8:40-9:00 Rainer Volkamer, CU Boulder - TORERO Science Lead Al Cooper, NCAR/RAF - NSF/NCAR GV Chief Scientist Pavel Romashkin, NCAR/RAF - Project Manager Brigitte Baeuerle, NCAR/EOL - Logistics support TORERO - Science Objectives, Platforms and Activities 9:00-9:40 Rainer Volkamer, CU Boulder 9:40 SESSION ONE – TORERO BOUNDARY LAYER OBSERVATIONS CHAIR: Chris Fairall, NOAA/ESRL/PSD CO-CHAIR: Byron Blomquist, UHawaii Cruise KA-12-01 aboard RV Ka'imimoana 9:40-10:00 Sean Coburn and Rainer Volkamer, CU Boulder 10:00-10:20 Very short lived halocarbons (VSLH) in air and seawater Lucy Carpenter, University of York, UK 10:20-10:40 Air-Sea Measurements from Ships Chris Fairall, NOAA/ESRL/PSD



Thank you! Questions?

http://www.eol.ucar.edu/projects/torero

Steve Williams (sfw@ucar.edu)
Linda Echo-Hawk (echohawk@ucar.edu)