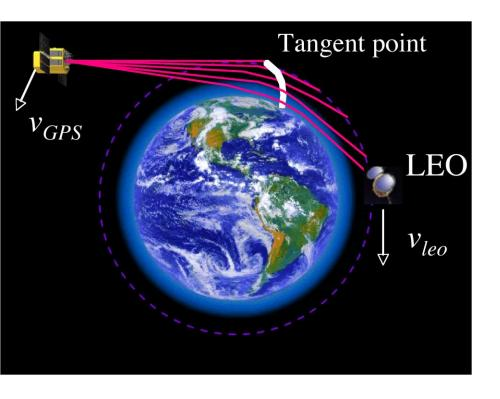
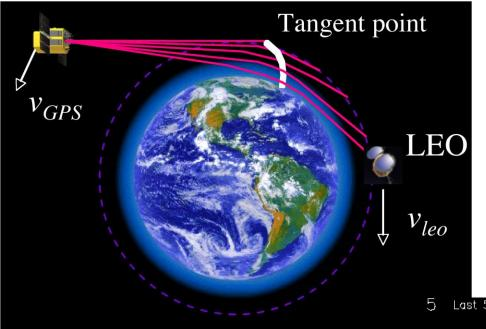
#### **GPS RO Soundings for DYNAMO**

Bill Kuo, Bill Schreiner, Doug Hunt
UCAR COSMIC



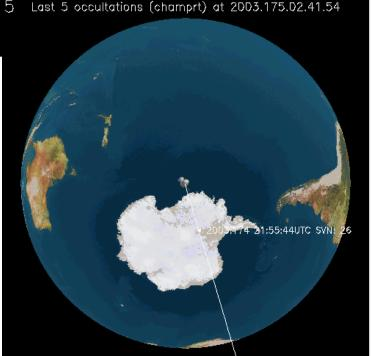
The LEO tracks the GPS phase while the signal is occulted to determine the Doppler


The velocity of GPS relative to LEO must be estimated to ~0.2 mm/sec (velocity of GPS is ~3 km/sec and velocity of LEO is ~7 km/sec) to determine precise temperature profiles



The LEO tracks the GPS phase while the signal is occulted to determine the Doppler

The velocity of GPS relative to LEO must be estimated to ~0.2 mm/sec (20 ppb) to determine precise temperature profiles





## COSMIC (Constellation Observing System for Meteorology, Ionosphere and Climate)

6 Satellites was launched:

01:40 UTC 15 April 2006

Three instruments:

**GPS receiver, TIP, Tri-band beacon** 

- Weather + Space Weather data
- Global observations of:

Pressure, Temperature, Humidity

Refractivity

Ionospheric Electron Density

Ionospheric Scintillation

- Demonstrate quasi-operational GPS limb sounding with global coverage in near-real time
- Climate Monitoring
- COSMIC's expected mission life is April 2011. However, we anticipate it will continue to operate through 2014, with possibility of some degradation.

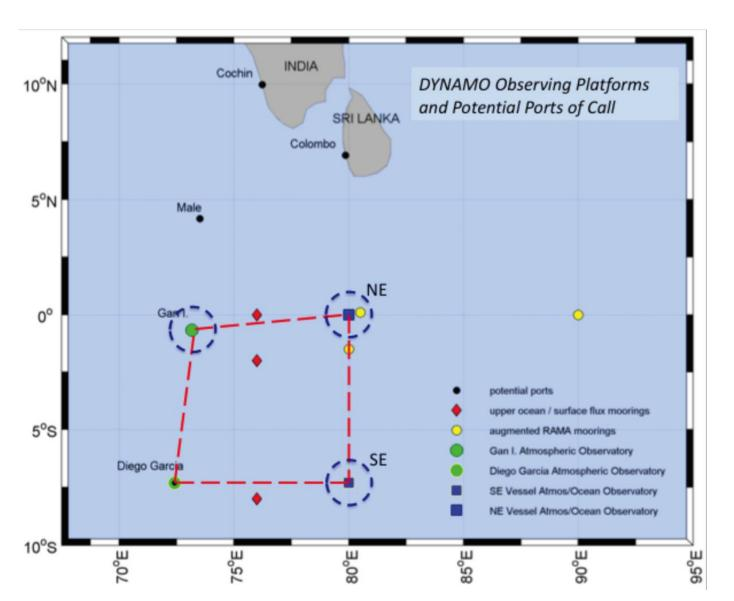
A Joint Taiwan-U.S. Mission

**FORMOSAT-3** in Taiwan

#### What does COSMIC provide?

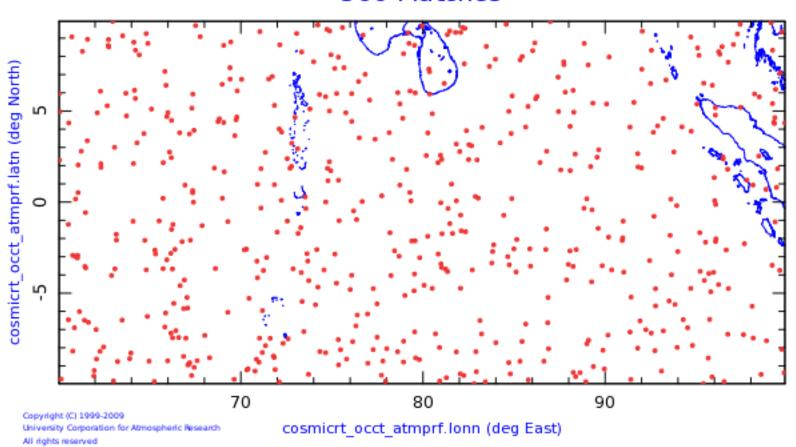
- COSMIC provide GPS radio occultation soundings (as a function of height):
  - Bending angles
  - Refractivity (e.g., density)
  - Retrieved temperature and moisture (through 1-D Var)
- Derived products:
  - PBL height
  - Tropopause height
- Provide COSMIC soundings in real-time during DYNAMO
- Predicted COSMIC sounding location in the next two weeks

# **DYNAMO Observing Platforms**



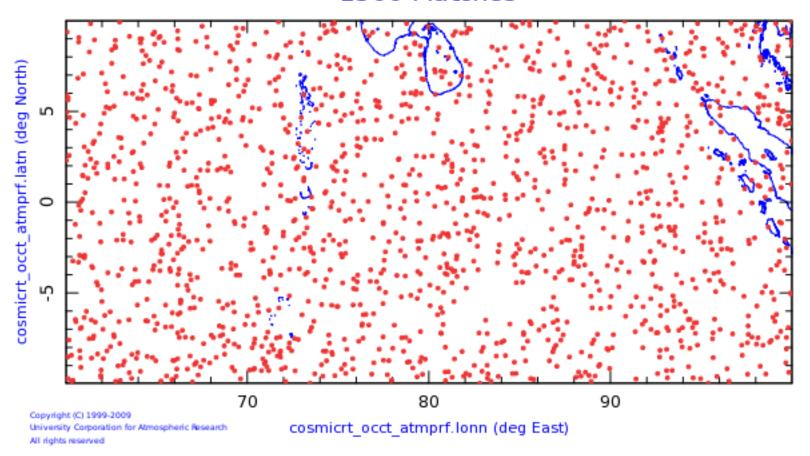
#### October 1, 2009 – November 9, 2009





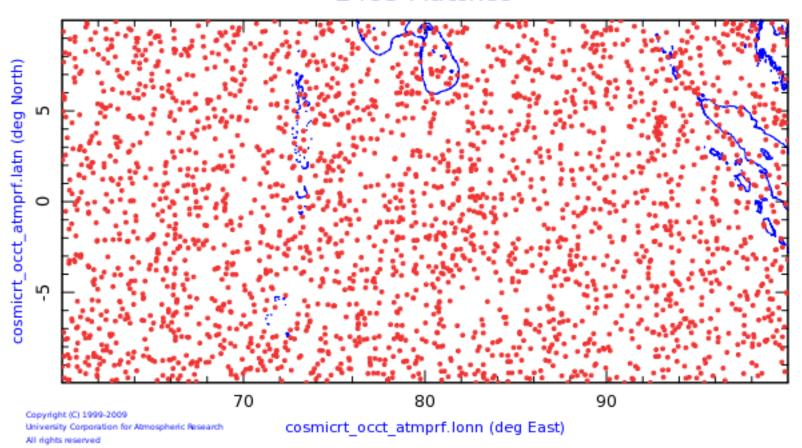
## October 1, 2009 – January 15, 2010

#### 1500 Matches



## October 1, 2009 – March 31, 2010

#### 2483 Matches



## Typical Skew-T plot from COSMIC

