









CAM5/CARMA Comparisons to Global Hawk Observations: A Look at In Situ vs. Detrained Ice Model Parameterizations



C. Maloney, O.B. Toon, C. Bardeen, G. Diskin, M. McGill, A. Rollins, T. Thornberry, and S. Woods

Focus

- To evaluate CAM5/CARMA at 1x1 degree resolution with aircraft observations.
 - Improve cirrus cloud representation in the model

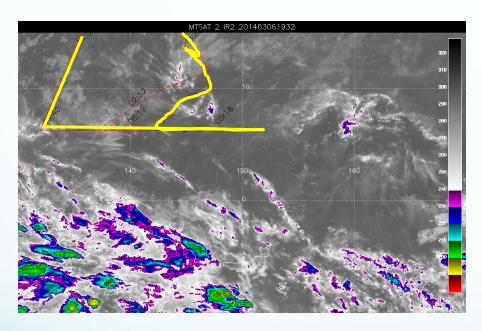
- Can we learn anything new about cirrus cloud microphysics with this comparison?
 - in situ clouds vs. detrained clouds?

We compare global model simulations to aircraft observations

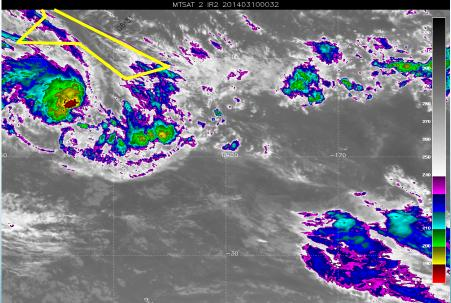
- Model was run at 1x1 degree resolution
- Interpolated grid boxes along the flight track
 - 4 closest horizontal grid boxes
 - Last and current time step
- Model nudged by GEOS5 re-analysis data
- CAM5/CARMA uses subgrid parameterizations

Two flights that might be very different

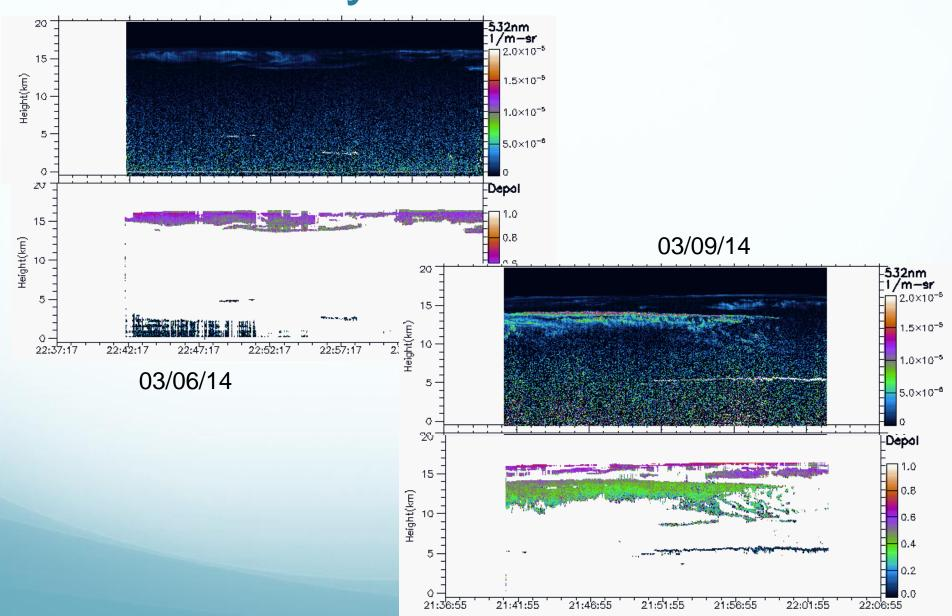
03/06/14



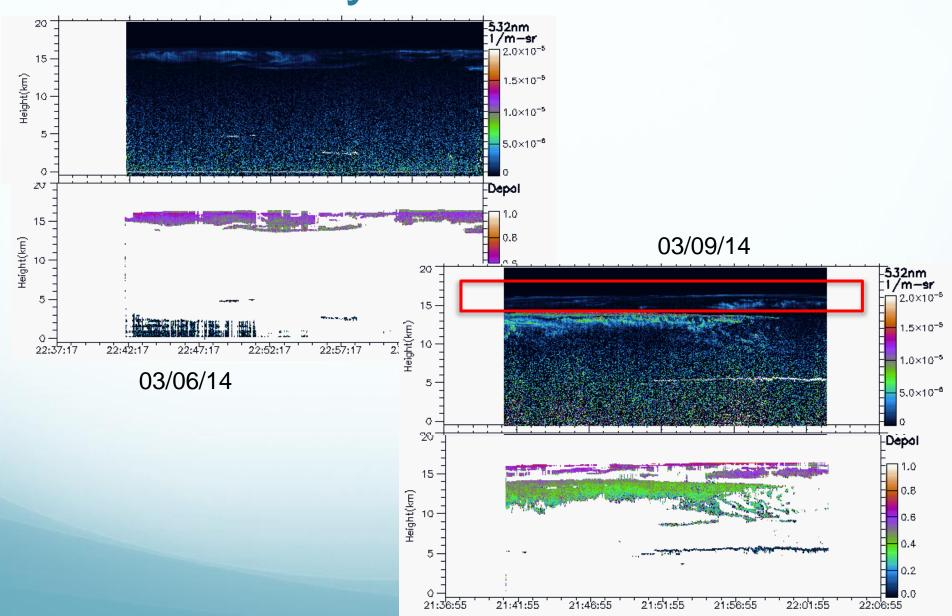
03/09/14



Do They Look Different?

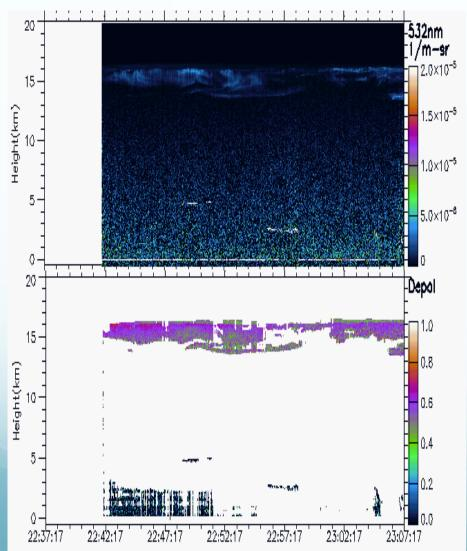



Do They Look Different?



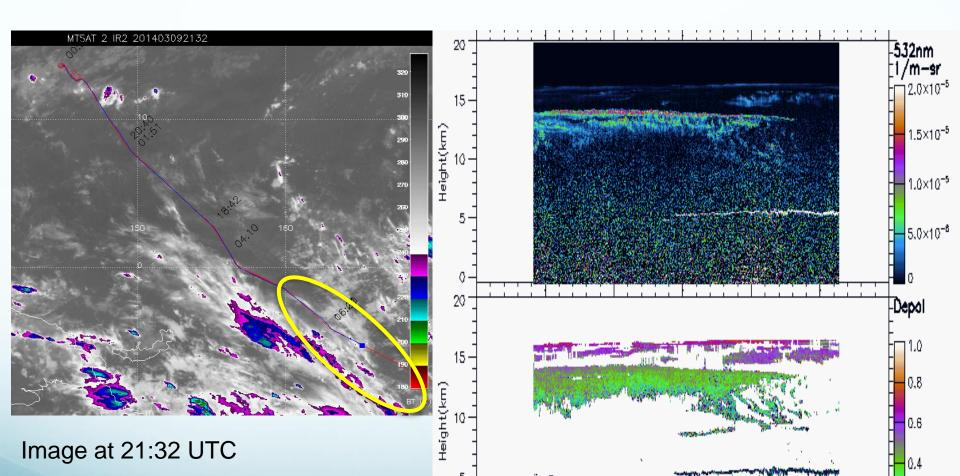
Thin clouds on 03/06/14 flight appear to be in situ

22:21 to 22:30 UTC from 13.7km to 15km



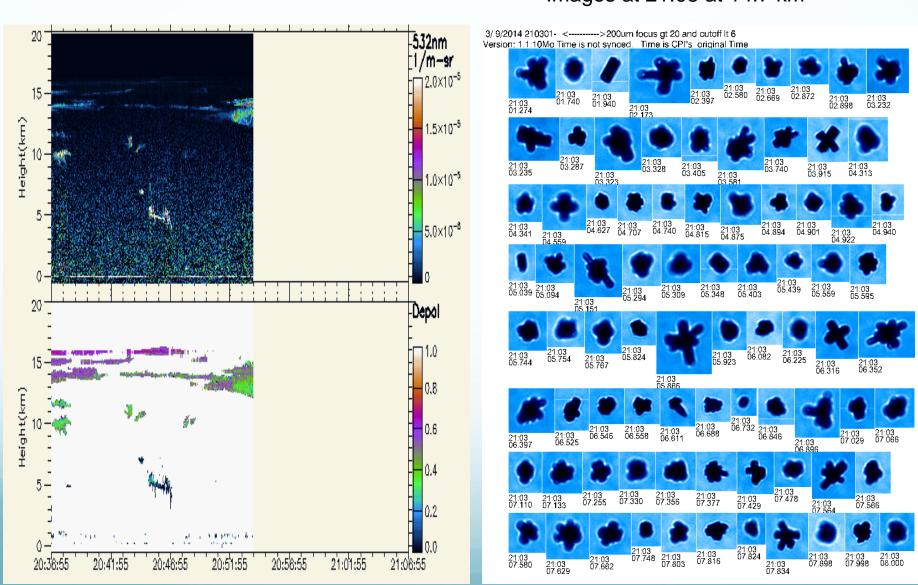


Two cloud layers seen in 03/09/14 flight

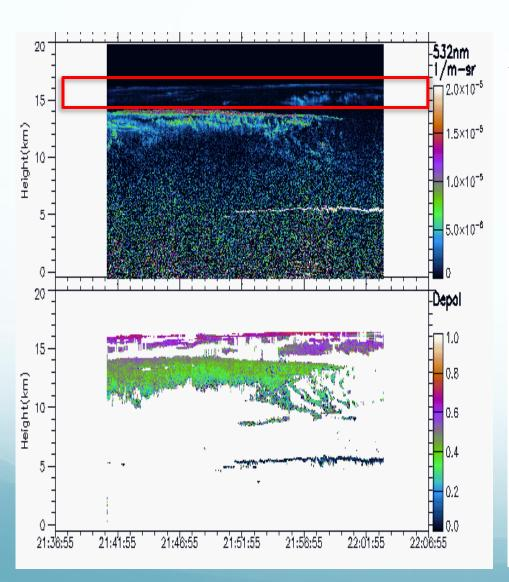


Low cirrus shows large bullet rosettes

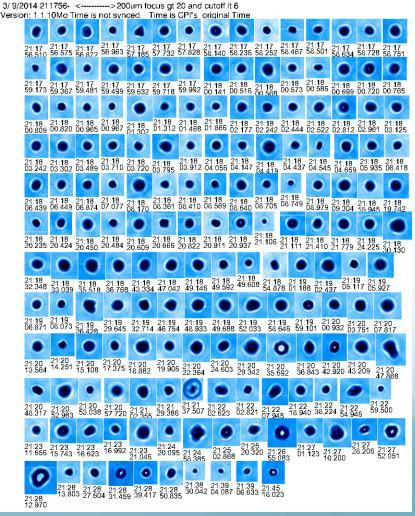
Images at 21:03 at 14.7 km



High cirrus layer shows small spheroids and plates

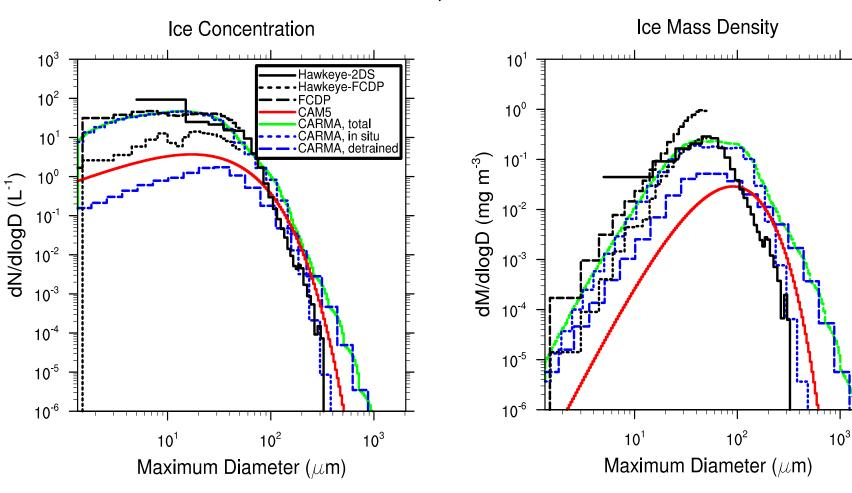


Images from 21:17 – 21:45 UTC at 13.7 km to 15.7 km



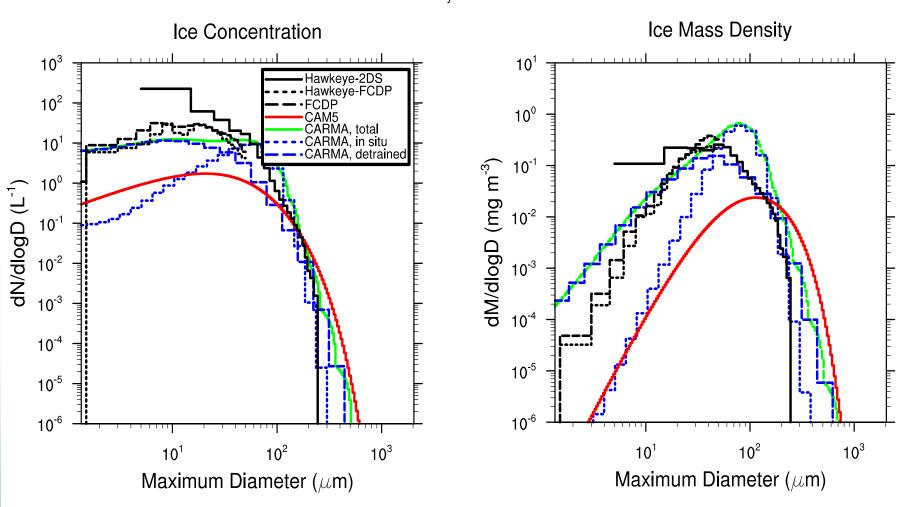
What does our model show?

ATTREX3, 20140306



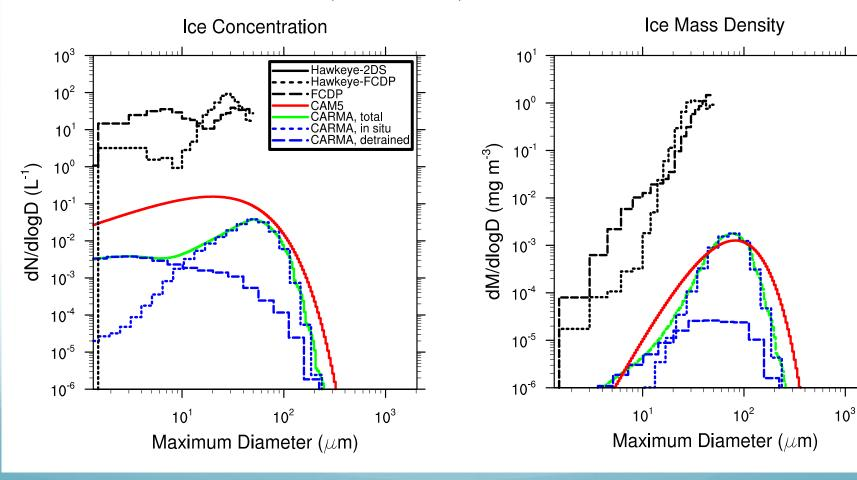
What does our model show?

ATTREX3, 20140309

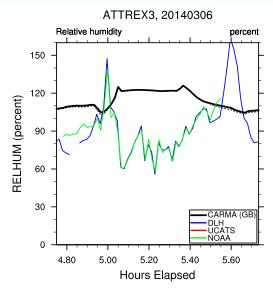


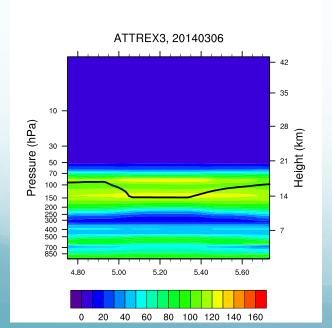
Model representation of 03/06/14 flight segment of interest

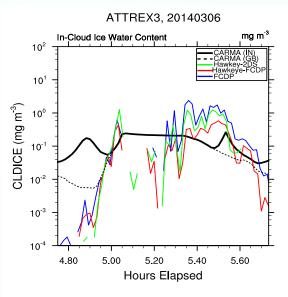
ATTREX3, 20140306, 22:21 to 22:30 UTC

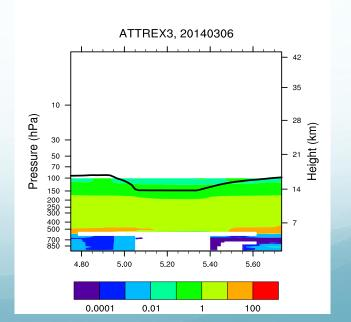


Flight Segment Profile



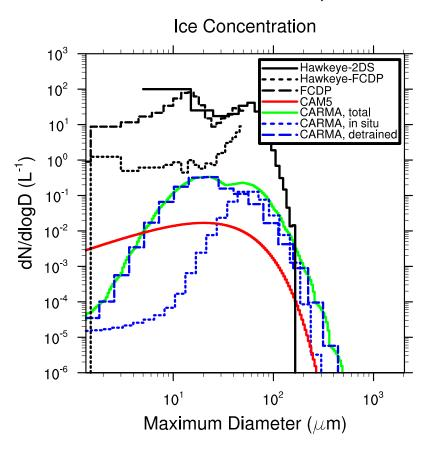


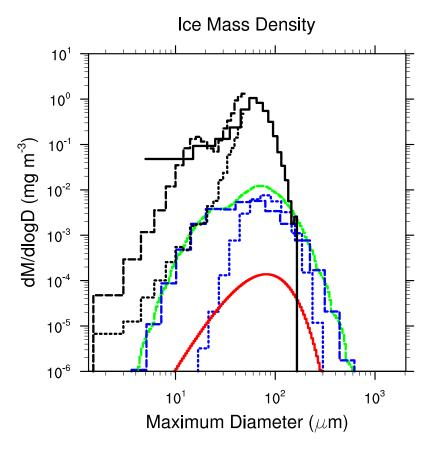




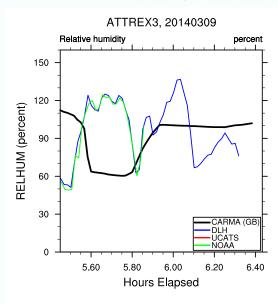
Model representation of 03/09/14 flight segment of interest

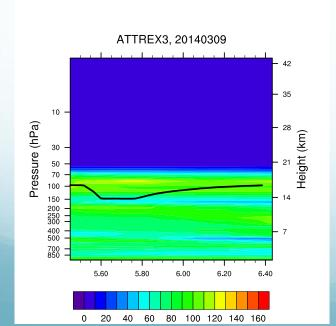
ATTREX3, 20140309, 20:55 to 22:00 UTC

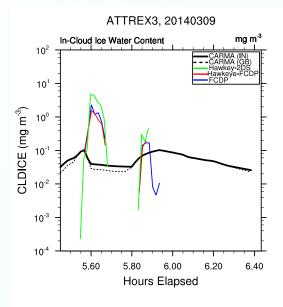


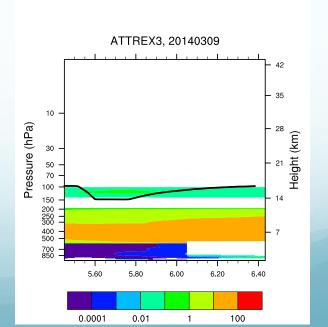


Flight Segment Profile









Recap

- Performed a comparison of the CAM5/CARMA model to observations from the Global Hawk at a 1x1 degree resolution
- Different types of in situ cirrus are seen in the observations, but the model ice habit in the 03/09/14 case disagrees.
- Model struggles capturing detailed features along the flight track

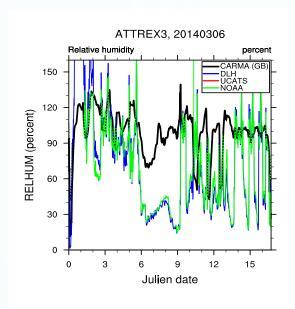
Future work

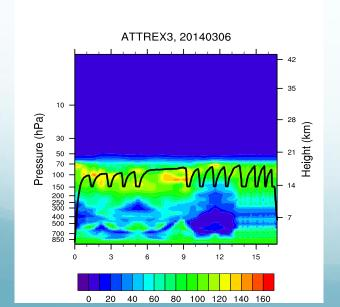
- Increase field of view to compare gross features such as cloud fields in the region
 - Use CALIPSO data
- Evaluate best ice habit assumptions for CARMA
- Continue to modify treatment of water vapor in CAM5/CARMA

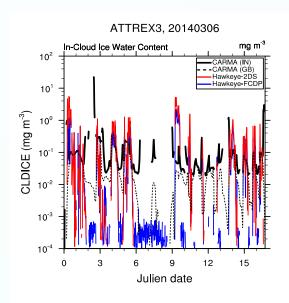
Thank You

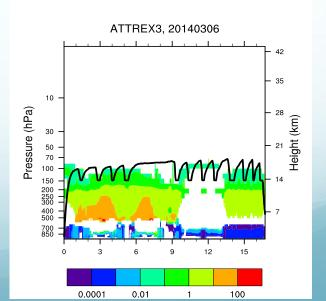
Extra Slides

Full 03/06/14 flight profile

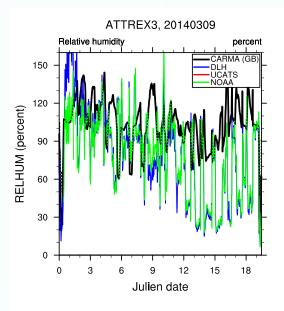


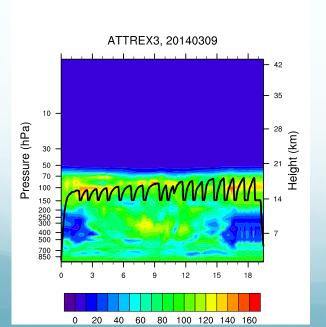


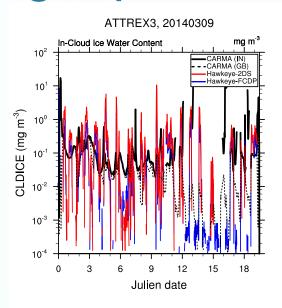


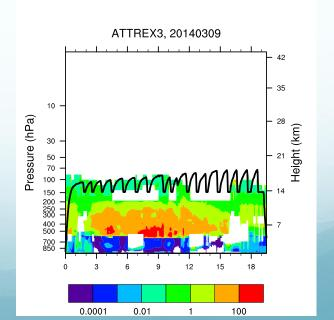


Full 03/09/14 flight profile

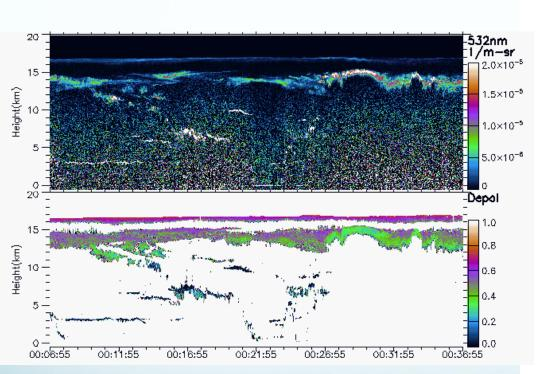


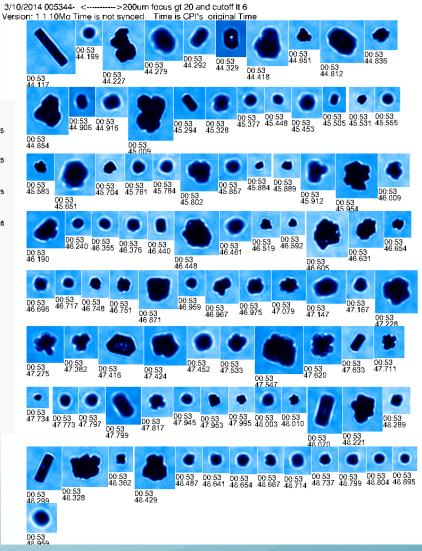






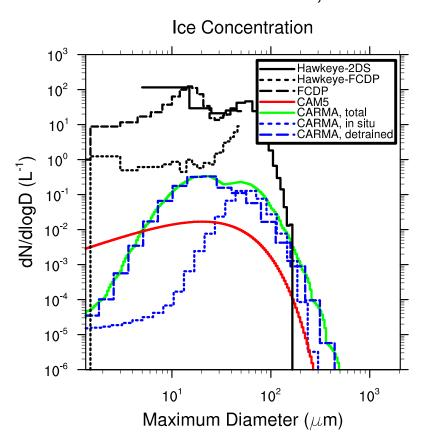
Southern convection of 03/09/14 flight

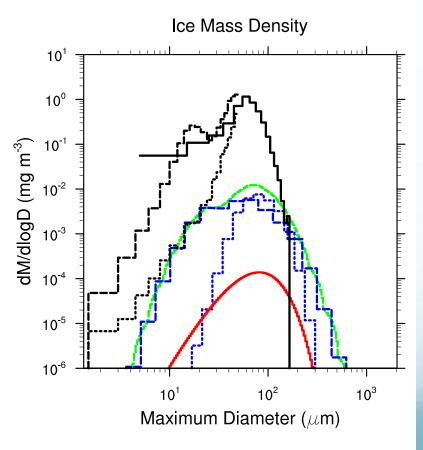




Model representation of flight segment

ATTREX3, 20140309, 00:00 to 01:06 UTC





Previous studies show CAM5/CARMA improves on CAM5

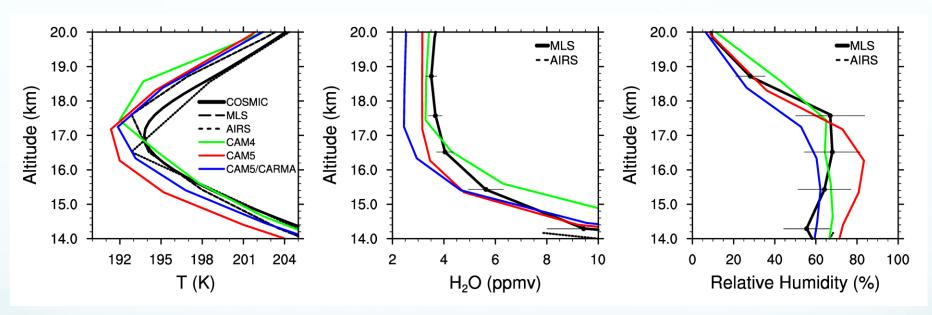


Figure 9 from Bardeen et al (2013) showing annual tropical averages compared to MLS, AIRS, COSMIC satellite data sets

CAM5/CARMA excels at altitudes below Tropopause

We compare global model simulations to aircraft observations

- Model was run at a resolution of 1x1 degrees
- We then interpolated grid boxes along the flight track
 - 4 closest horizontal grid boxes
 - Last and current time step
- Model was nudged by GEOS5 reanalysis data
- CAM5/CARMA uses subgrid parameterizations

